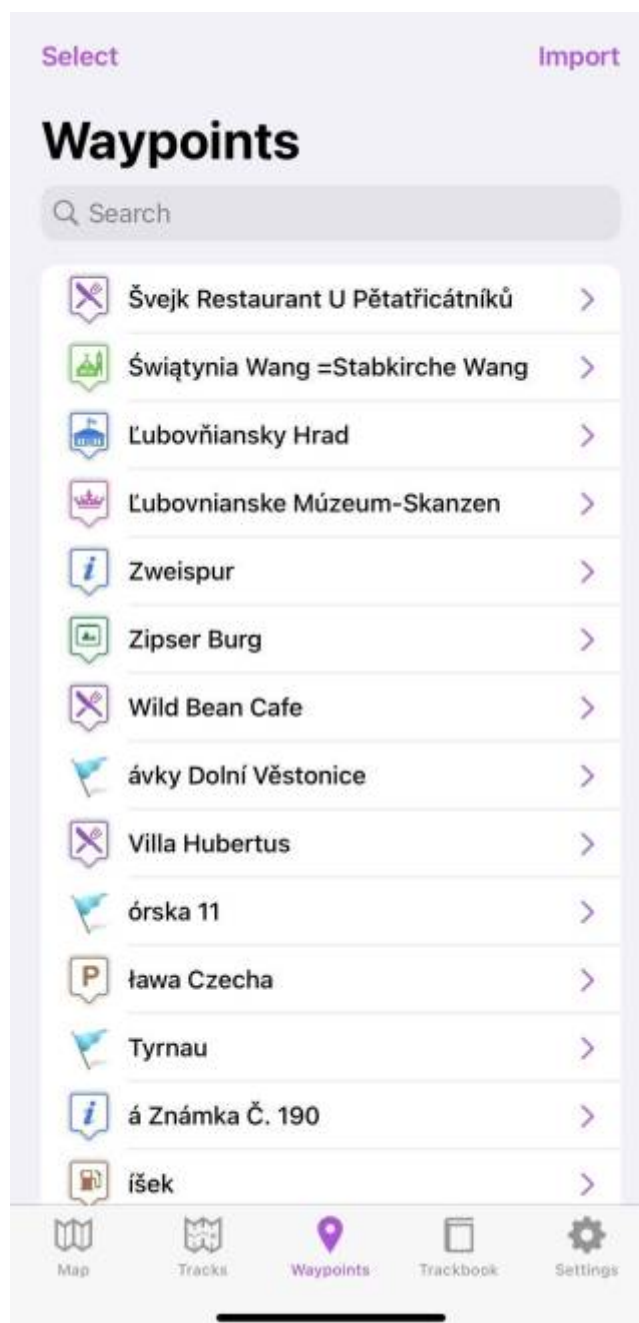


Waypoint information

The waypoint tab screen shows imported or added waypoints. You can also find information about importing waypoints on this page [this page](#).





To show waypoint details, tap on the waypoint in the list. Waypoint details contains these information:

- **Latitude and Longitude** - coordinations of the waypoints that can't be changed.
- **Color** - color of the waypoint in hexacode, or also with possibility to choose from palette. Color can be changed only for default symbol.
- **Symbol** - icon that should be displayed to represent the waypoint. You have the ability to

choose the icon to represent the waypoint.


- **Name** - name of the waypoint
- **Description**, often carrying the information how waypoint was created
- **Comment** - comment for the waypoint
- **Source** - the device on which was the waypoint recorded
- **Type** - type of data



The eye on the top of the screen disables or enables the appearance of the waypoint on the map tab. Sharing button allows you exporting of the waypoint. More information about exporting can be found on [this page](#).


< Gasthaus  


Data


Latitude	Longitude
49,160686°	22,458994°


Color
#FFDD0000 


Symbol
 Restaurant 






Name
Gasthaus 

Description
897 und Wetlina 

Comment
897 und Wetlina 

Source 

Type
user 

 Map  Tracks  Waypoints  Trackbook  Settings

From:

<https://docs.vecturagames.com/gpxviewerproios/> - **GPX Viewer PRO User Guide**

Permanent link:

<https://docs.vecturagames.com/gpxviewerproios/doku.php?id=docs:waypoints&rev=1674832724>

Last update: **2023/09/08 14:45**

